10 Leisure Walks of Discovery

A Boot Up ROYAL BERKSHIRE

Mike Cope

The county of Berkshire is bordered by Oxfordshire, Surrey, Hampshire, Buckinghamshire and Wiltshire, and its county town is Reading. Since the nineteenth century, it has been referred to as a Royal County due to the presence of a royal residence, Windsor Castle, in the north east of the county. This was formally recognised by the Her Majesty, Queen Elizabeth in 1958, and letters patent confirming this were issued in 1974. This book focuses on those parts of Berkshire most closely associated with that royal influence.

Windsor Castle is a favourite home of the Royal Family and the largest castle in England. Just across the river is Eton College - the most famous public school in the world. It has educated nineteen British Prime Ministers and sent forth 'a cohort of distinguished figures'. Windsor Great Park is owned by the Crown Estate and comprises 4,800 acres of woodland, farms and open fields, much of which is now open to the public. In former times it used to be part of a huge Royal hunting forest, dating back to the mid-thirteenth century.

The ten circular walks, eight of which include the Thames Path as part of the itinerary, range from 4 - 9½ miles They suit the needs of families, groups of friends or individuals looking for a gentle stroll or a longer walk, and reflect the many varied facets of the area – its people, its history, and its working landscape and will help first time visitors to experience some of the great scenery the area has to offer. Many of the walks feature a pub along the route. Halsgrove's newformat guidebook, containing maps, photographs and useful information will ensure a great walking experience. Packed with colour, the book is an ideal reminder of a visit to the area.

Walks included are:

Pangbourne and Purley on Thames • Reading and Shiplake • Henley-on-Thames • Hurley and Marlow Cookham • Dorney and Bray • Windsor and Eton • Windsor Great Park • Ascot Heath• Swinley Forest



ABOUT THE AUTHOR

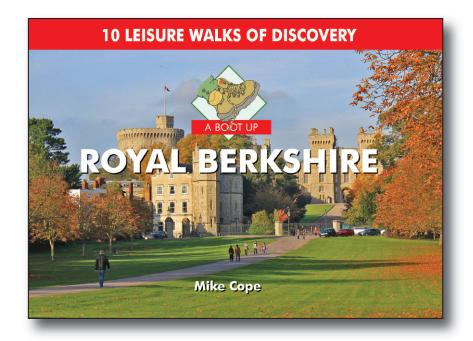
Mike Cope lives in Woking, Surrey and has been walking the Berkshire countryside with local and national walking groups for over 15 years. He is a freelance writer for Country Wolking magazine, and has published over 30 walking routes for Surrey, Hampshire and Staffordshire. He has a Ph.D. in analytical chemistry, and when he isn't walking or writing, works as a consultant to the pharmaceutical industry. One of his ancestors (Richard Cope) was once the Chapter Clerk at St George's Chapel, Windsor and Eton College.

HALSGROVE CATALOGUE

The full Halsgrove catalogue is available free or visit www.halsgrove.com for regional and category listings of available titles.

Halsgrove Publishing
Halsgrove House,
Ryelands Business Park,
Bagley Road, Wellington,
Somerset TA21 9PZ
Tel: 01823 653777
Fax: 01823 216796
www.halsgrove.com
e-mail: sales@halsgrove.com

HALSGROVETITLE INFORMATION



Format: Hardback with full colour cover, 64pp, 110x155mm,

illustrated with colour photographs and sketch maps.

Price: £4.99

ISBN: 978 0 85710 042 9

Imprint: PiXZ Books Published: July 2011





Great Books from your Local Bookseller



Eton College from the playing fields



Spring azaleas in the Valley Gardens

right hand edge of cattle field with weir

on right hand side. Go through two more gates before reaching a way-marked junction.

Turn left here towards
Shiplake and along the edge
of high flint wall. Zig zag right and

conifer hedge. Go through two more gates and then bear left over a bridge.


Turn right along road and continue until you reach a T-junction. Turn right for the station car park or left if you've parked your

car along Station Road. If you came by train, then there is a regular service (every 40 minutes) to Reading (changing at Twylord).


then left at junction along narrow enclased path, bounded by large



Black Potts Weir



Example of a double-page spread.





Boat house on the Buckinghamshire bank of the Thames